



This project is funded by the European Union

# REGIONAL STRATEGY FOR SUSTAINABLE HYDROPOWER IN THE WESTERN BALKANS

Demonstration of HDS-GIS in Support of the Project

Miloš Golubović

Mladen Simić

1st Workshop, Podgorica, 30-31 March 2017



#### **Table of contents**

- Introduction
- Outline of GIS application (common platform)
- Background data
- HPP projects
- Demonstration of GIS contents and capabilities / covered by online presentation
- Reporting and filtering
- Conclusions
- Major next steps



#### WBEC-REG-ENE-01

# **Introduction Objectives for GIS Application**

- Hydropower development is strongly related to geographic context (HPPs, rivers, digital elevation model - DEM, protected areas, etc.)
- Objectives that lead to creation of this application:
  - Storing of data (central GIS database)
  - Understading of spatial relationships between different data that influence the assessment leading to proper decisions
  - Presentation of data and results of the study
- The GIS application consists of web-based GIS viewer GDi LOCALIS Visios with advanced functionality, running on top of Esri ArcGIS platform
- Geographic content related to the Study is embedded into the existing web GIS application already developed for the purpose of previous IPF3 projects

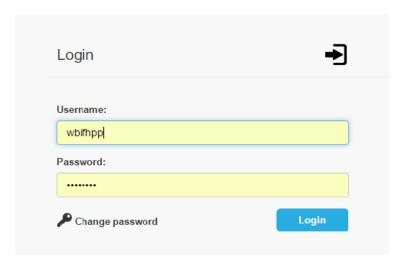


### **Outline of GIS Application**

#### **Common platform**



Login to system





### Outline of GIS Application Application login and main components

- The application is currently available on GDI web server
- User manual for the application (prepared for the REG.CON study) may be distributed to assigned users
- The WB6 region is in focus and the visibility is adjusted to the study needs (set for the user group)





## Outline of GIS application Users and user rights

- Authorisation to view and edit data will be defined in line with wider agreement on the project level; any agreement on this needs to be technically implemented – not subject to this Workshop
- Assumed user levels:
  - "view" and "view and edit" users in the development stage
  - full contents "view" and "view and edit" users in the final and contents update stages
  - limited contents "view" users several limitation levels



# **Outline of GIS application Major components of the HDS-GIS**

 Hydro Power Plants both existing and planned

 Background data support data to the performed analyses







## **Background Data Sources and quality issues**

- Background data may be in form of vectors or "dummy" backgrounds, such as maps
- Background data are:
  - data integrated from other projects or publicly available databases
  - data officially received from institutions contacted throughout the study
  - data produced by the IPF team experts
- The PTEs checked the quality of the background information and selected a set of data which should be used and presented in the GIS application
- Improvement and extension of some data was done to meet the needs of the project



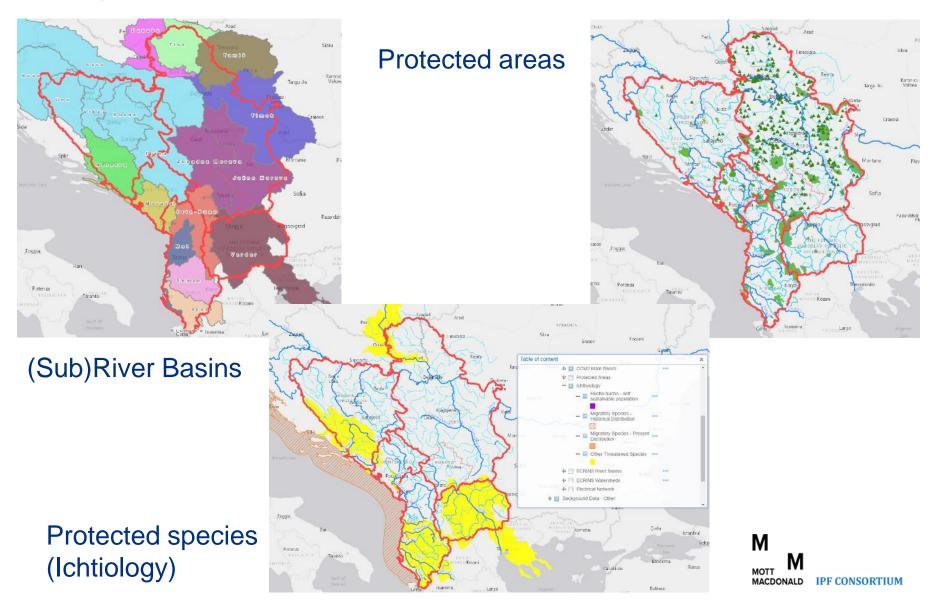
## **Background Data Major applied information**

- Rivers based on CCM2 database, improved and extended by additional rivers and tributaries
- Classification of hydrographic elements (drainage basin, watershed, river basin, (sub) river basin, river, tributaries), based on ECRINS
- Protected areas, based on data acquired from national institutions and open source information
- Ichtiology (hucho hucho, migratory and other threatened species)
- Electrical network data (transmission only)
- Other data (roads network, precipitation, DEM, etc.)





# **Background Data Major applied information - screenshots**



### **Hydro Power Plants Considered groups of HPPs**

- All considered HPPs, where some data have been collected and stored are grouped under certain criteria
- Size of HPP small (<10MW) and large (>10MW)
- HPP implementation status
  - Planned HPPs
  - HPPs under construction
  - Existing HPPs, with or without plans for refurbishment (all capacities)



### Hydro Power Plants Set of collected data

- Data collected by Project Team Experts and national support experts
- Overall set of collected data exceeds the scope of data set presented in GIS – all information stored in a spreadsheet form
- The following groups of information are collected
  - TAB 1 / BASIC INFORMATION
  - TAB 2 / HYDROLOGY / WATER-MANAGEMENT
  - TAB 3 / TEHNICAL INFORMATION
  - TAB 4 / ECONOMIC & FINANCIAL
  - TAB 5 / ENVIRONMENTAL & SOCIAL
  - TAB 6 / MATURITY
  - TAB 7 / OTHER ASPECTS
  - TAB 8 / MCA RESULTS



### **Hydro Power Plants Some data properties**

All projects / HPPs have unique ID to be referred to

WB6.HMP.000

- "Location" coordinates, given in WGS84 system, refer to location of HPP "machine house"
- Additional location information, where necessary dam
- Some data are relevant for existing HPPs only, other data are for planned HPPs only – to be taken into account
- Etc.



### Demonstration of GIS Contents and Capabilities Summary – background data and HPPs

- Description of the region
- Hydrology data
- Geography of the Region
- Existing HPPs
- Planned HPPs
- Environmentally protected areas in the Region and ichtiology
- Grid connections
- Results of the MCA and performance of projects



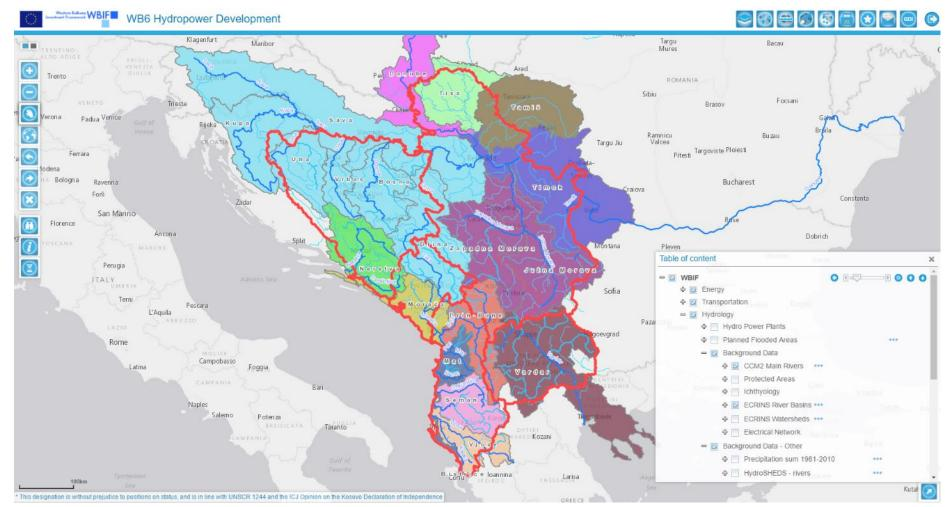
### Demonstration of GIS contents and capabilities Study region – WB6 Region



# **Demonstration of GIS Contents and Capabilities River systems of the Region**

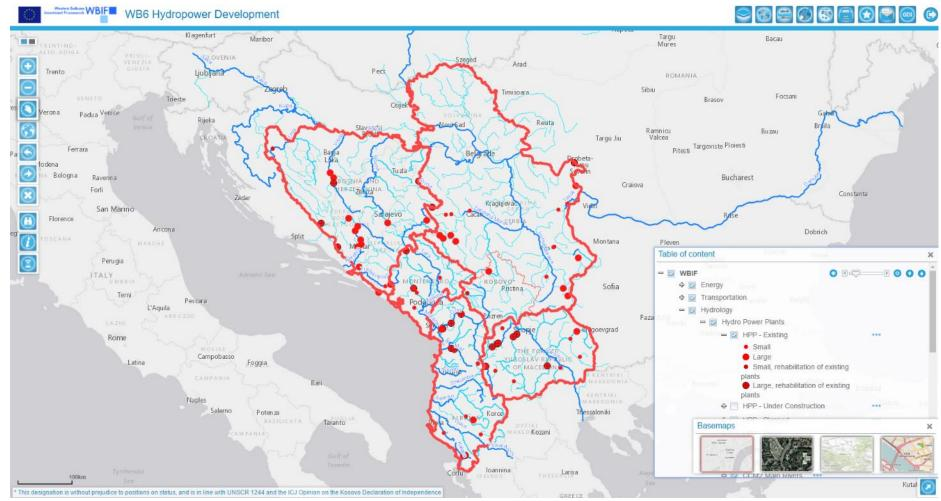


# Demonstration of GIS Contents and Capabilities Major river basins and (sub)river basins



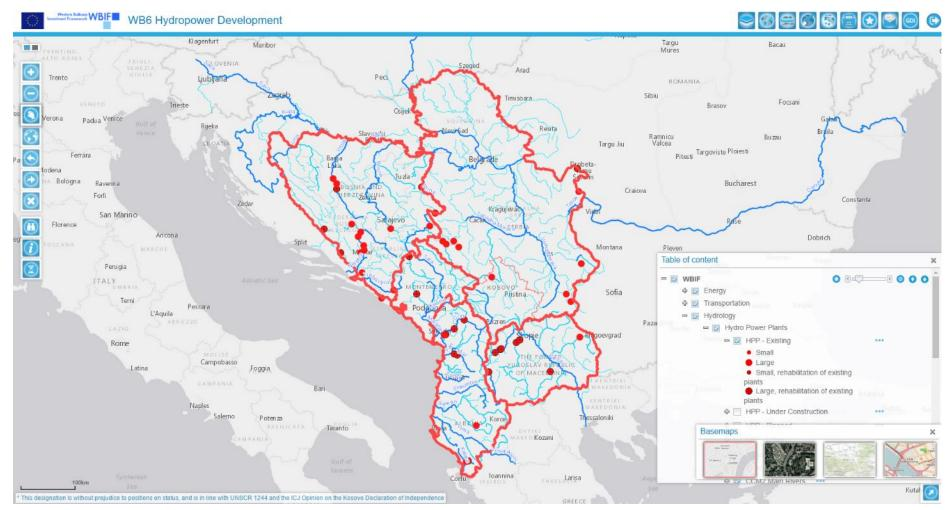


# Demonstration of GIS Contents and Capabilities Existing hydro power plants (small and large scale ->10 MW)



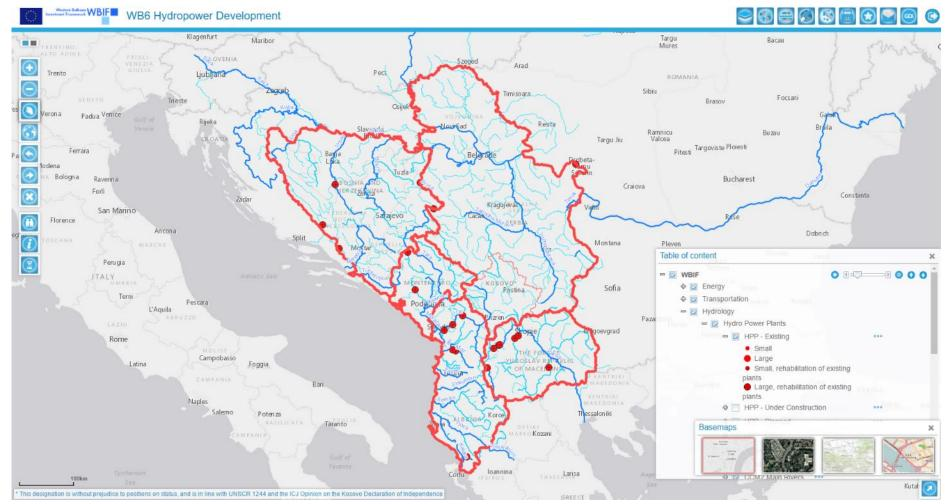


# **Demonstration of GIS Contents and Capabilities Existing hydro power plants (large scale only, 55 HPPs)**



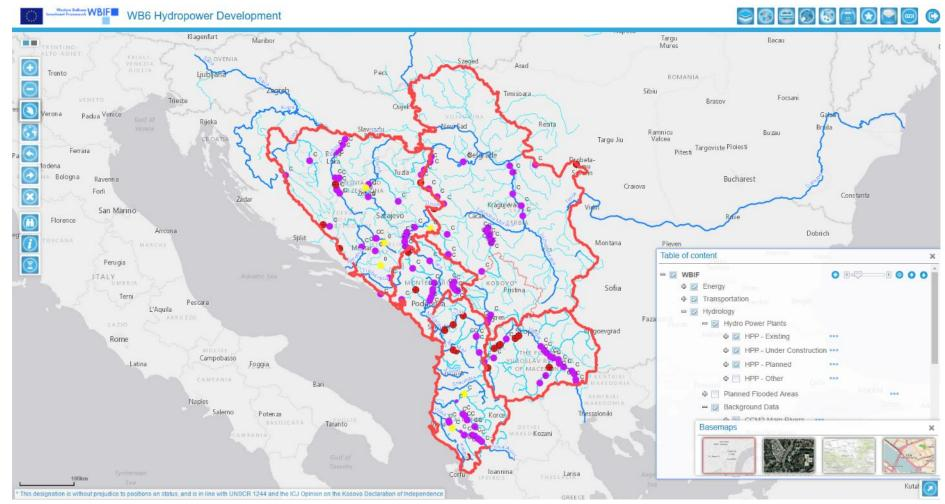


# Demonstration of GIS Contents and Capabilities Existing hydro power plants (>10 MW)— with refurbishment projects



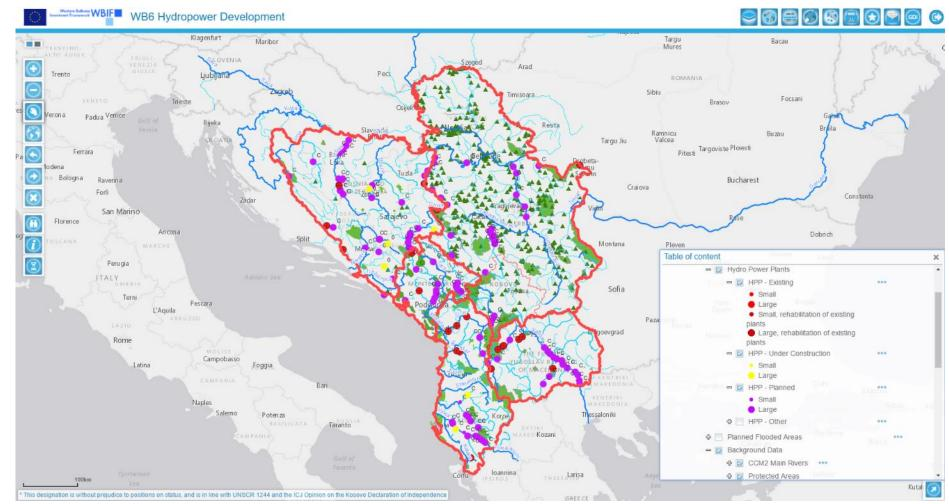


# Demonstration of GIS Contents and Capabilities Hydro power plant projects added

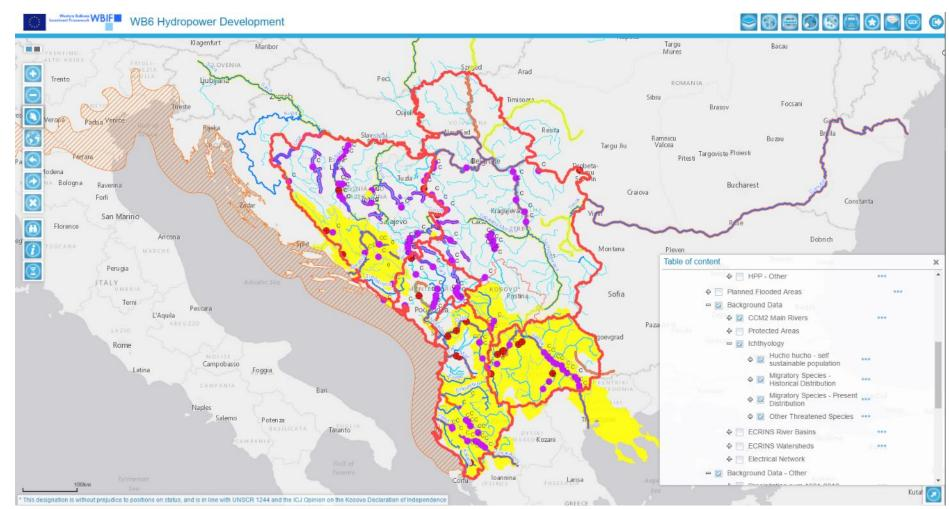




### **Demonstration of GIS Contents and Capabilities Protected areas**

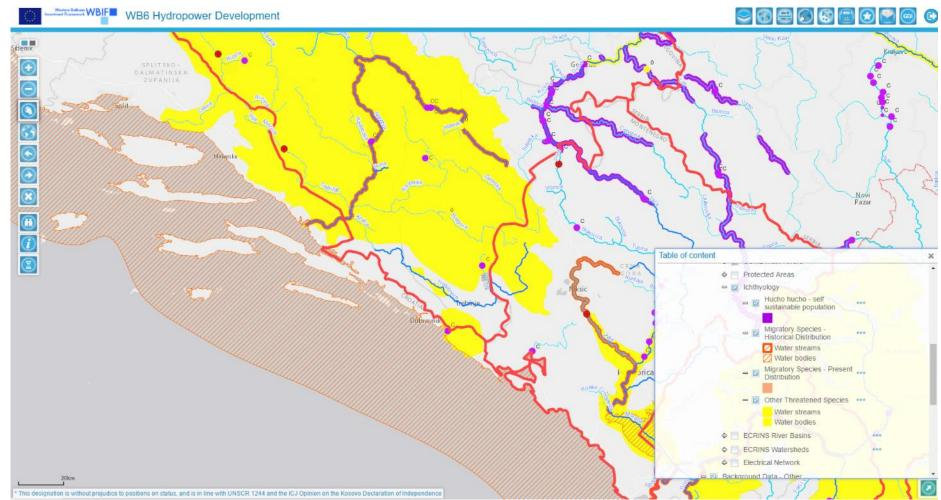


# Demonstration of GIS Contents and Capabilities Ichtiology – hucho hucho, migratory and other threatened species






### Demonstration of GIS Contents and Capabilities Ichtiology – hucho hucho, migratory and other threatened species





### Reporting and Filtering GIS application outputs and advanced options

- Planned outputs to be finalised in later stages:
  - Project fiches for selected projects (annexes to BRs)
  - Export of filtering results
     (such as "champion" projects) –
     in form of xls-tables with selected set of data
  - Export of maps with selected filtered data (with use of different colours for different levels of data)
- Filtering of data can be used to filter out any required set of data on the predefined set of criteria



MOTT MACDONALD IPF CONSORTIUM

#### **Conclusions**

- The GIS application is used for storing of data (central GIS database), understading of spatial relationships between different data and presentation of data and results of the Study (workshops and reports)
- The application is currently available on GDI web server and will be available for viewing based on the eventual agreement with the Client (DG NEAR)
- The currently stored data can be used to present different background data and hydro power plants, including results of the MCA analysis
- Reporting will include preparation of project fiches



#### **Major Remaining Steps**

- Completion of up-to-date HPP data
- Ranking of data based on results of the MCA analysis and input of more detailed information on "A" projects
- Grid connection data to be presented graphically
- Reports and optimal filtering criteria
- Definition of users and data sets to be made available



#### **WBIF-IPF 3 Consortium**





**ATKINS** 

www.wbif-ipf.com